



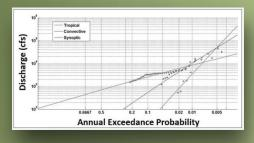
## **ATMOSPHERIC CIRCULATION**

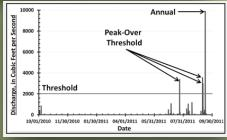


**EXTREMES** 



#### **DROUGHTS**







### **EXTREME VALUE STATISTICS**

# EXTREME EVENTS


LAB

### **ENHANCED** MOISTURE FLUX

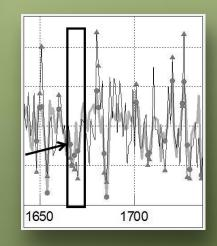




**SNOW COVER** 



### **RING WIDTH EXTREMES**



PAST **STREAMFLOW EXTREMES**